







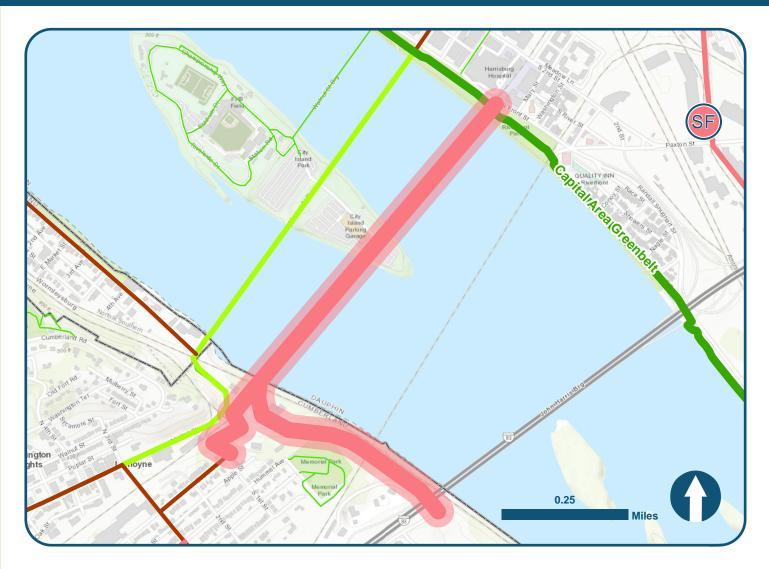
Utilizing existing abandoned railroad bridge to provided non-motorized access across Susquehanna River, from City of Harrisburg to Lemoyne Borough and New Cumberland Borough

### Comments

Currently programmed on TYP (MPMS 102733); Significant recreational, tourism, and economic development potential with connections to trails/facilities currently in development

## Legend

- Short Term Priorities
- Long Term Priorities
- Existing Minor Trails
- Existing Major Facilities
- In Development
- Proposed Off-road
- Proposed On-road



Municipality: City of Harrisburg & Lemoyne Borough
 Location: Cumberland Valley Railroad Bridge (aka CAT Intermodal Bridge) and connecting trails
 Length: 0.75 miles (bridge); 0.66 miles (connecting trails)
 Non-motorized Crash History (2012-2022): n/a
 Relevant Studies: Cross Rivers Connections Study, PEC Trail Connectivity Assessment







Providing a continuous offroad connection to fill gap in Capital Area Greenbelt from Vaughn Street in Harrisburg to Linglestown Road in Susquehanna Township

### Comments

Identified as a High Priority Transportation Need in the HATS Regional Transportation Plan and as a candidate project in FFY 2025-2028 TIP development

## Legend

- Short Term Priorities
- Long Term Priorities
- Existing Minor Trails
- Existing Major Facilities
- In Development
- Proposed Off-road
- Proposed On-road



Municipality: Susquehanna Township
Location: Susquehanna Riverfront between Vaughn Street and Linglestown Road
Length: 1.7 miles
Non-motorized Crash History (2012-2022): n/a
Relevant Studies: Building a Better Greenbelt, Susquehanna Twp Active Transportation Plan









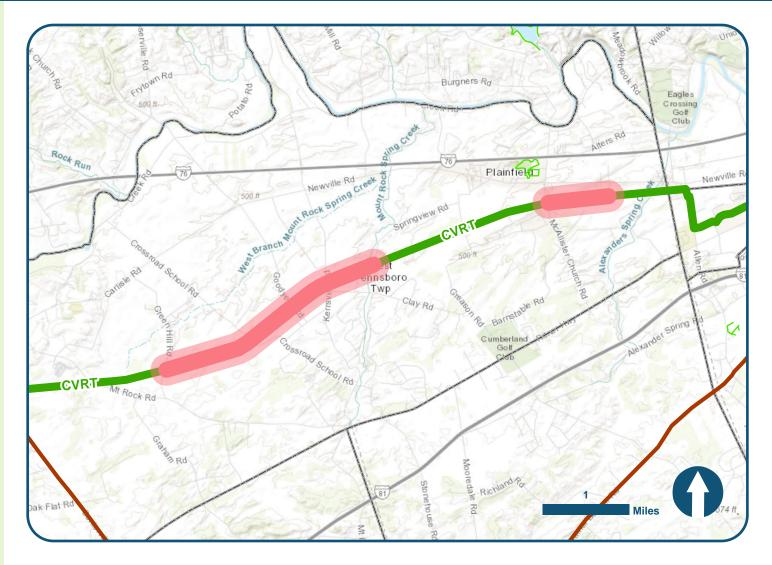
Filling existing gaps in the Cumberland Valley Rail Trail to provide continuous off-road facility between Carlisle Borough and Shippensburg Borough

### Comments

Important regional attraction for non-motorized transportation and recreation; possible route of September 11 National Memorial Trail

## Legend

- Short Term Priorities
- Long Term Priorities
- Existing Minor Trails
- Existing Major Facilities
- In Development
- Proposed Off-road
- Proposed On-road



Municipality: West Pennsboro Township Location: Cumberland Valley Rail Trail Length: 3.41 miles Non-motorized Crash History (2012-2022): n/a Relevant Studies: Newville to Carlisle Corridor Assessment









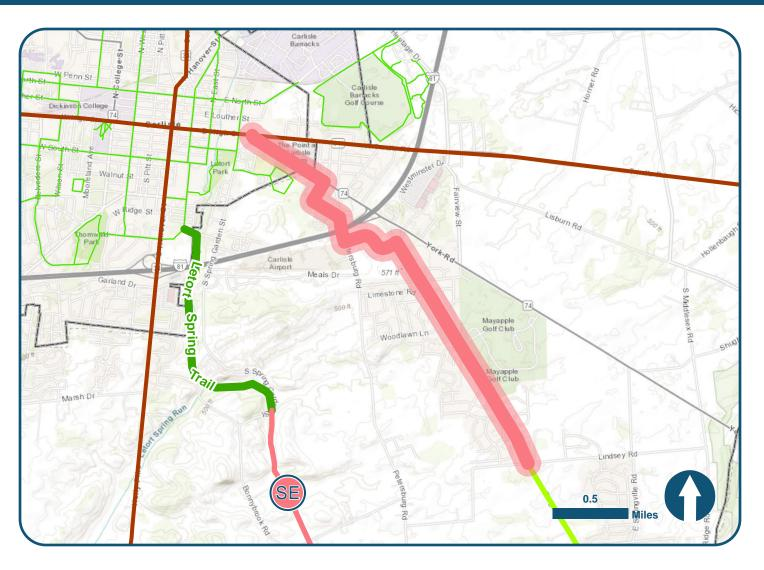
Providing a designated nonmotorized connection from Lindsey Drive into Carlisle Borough, establishing nonmotorized connection to Village of Boiling Springs

### Comments

Connection from Lindsey Drive to Village of Boiling Springs currently programmed on TIP (MPMS 119312)

## Legend

- Short Term Priorities
- Long Term Priorities
- Existing Minor Trails
- Existing Major Facilities
- In Development
- Proposed Off-road
- Proposed On-road



Municipality: Borough of Carlisle and South Middleton Township
 Location: Forge Road from Lindsey Drive into Borough of Carlisle
 Length: 3.17 miles
 Non-motorized Crash History (2012-2022): 7 total crashes (1 suspected serious injury)
 Relevant Studies: South Middleton Township Active Transportation Plan









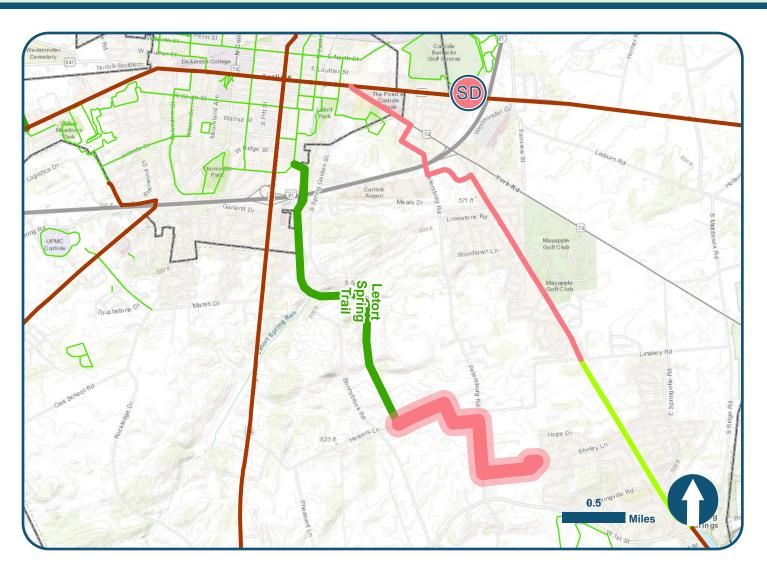
Extending Letort Spring Trail from existing terminus at Heisers Lane, connecting Borough of Carlisle to Borough of Boiling Springs

#### Comments

Important non-motorized regional facility; identified in South Middletown Township Active Transportation Plan

## Legend

- Short Term Priorities
- Long Term Priorities
- Existing Minor Trails
- Existing Major Facilities
- In Development
- Proposed Off-road
- Proposed On-road



Municipality: Borough of Carlisle and South Middleton Township
Location: Off-road trail along LeTort Spring Run
Length: 1.5 miles
Non-motorized Crash History (2012-2022): n/a
Relevant Studies: South Middleton Township Active Transportation Plan









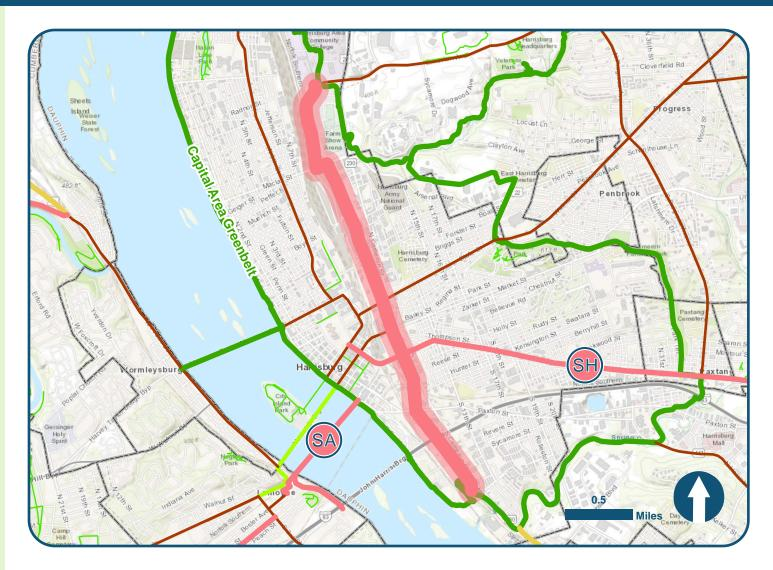
Incorporating a linear park/ non-motorized transportation facility into the ongoing Paxton Creek naturalization & de-channelization project

### Comments

Overall Paxton Creek project would provide significant ecological and economic development benefits, enabling implementation of transit-oriented development near Harrisburg Transportation Center

#### Legend

- Short Term Priorities
- Long Term Priorities
- --- Existing Minor Trails
- Existing Major Facilities
- In Development
- Proposed Off-road
- Proposed On-road



Municipality: City of Harrisburg
 Location: Along Paxton Creek, from Maclay Street to Capital Area Greenbelt
 Length: 3.41 miles
 Non-motorized Crash History (2012-2022): 1 total crash (1 suspected serious injury)
 Relevant Studies: Harrisburg TOD Master Plan









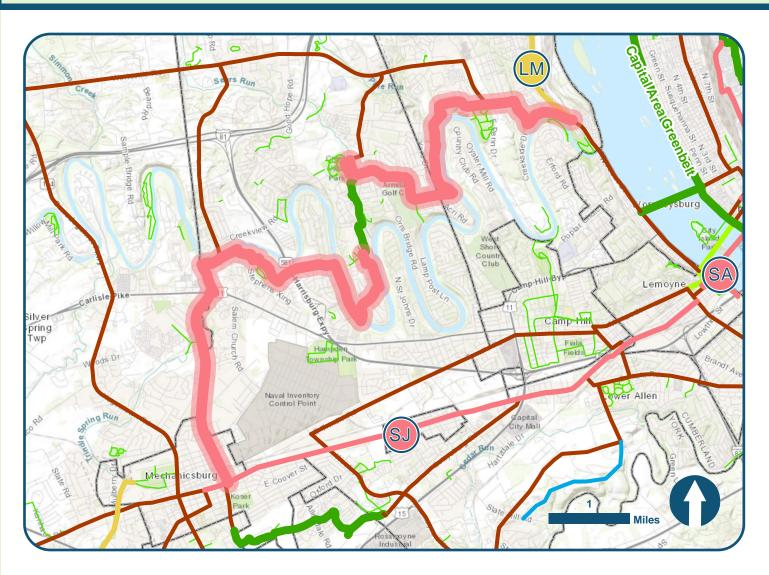
Utilizing combination of onand off-road facilities to create a cohesive path from Lambs Gap Road to Susquehanna River on planned and existing trails as well as low-volume, residential streets

### Comments

Identified in Conodoguinet Creek Trail Greenway Study; supported by advocacy group Friends of the Conodoguinet Greenway

#### Legend

- Short Term Priorities
- Long Term Priorities
- Existing Trails
- Existing Major Facilities
- In Development
- Proposed Off-road
- Proposed On-road



Municipality: City of Mechanicsburg, East Pennsboro, Hampden, and Silver Spring Townships
 Location: Lambs Gap Road to US 11, along Conodoguinet Creek corridor
 Length: 11.74 miles
 Non-motorized Crash History (2012-2022): 6 total crashes (1 fatality)
 Relevant Studies: Conodoguinet Creek Trail Greenway Study









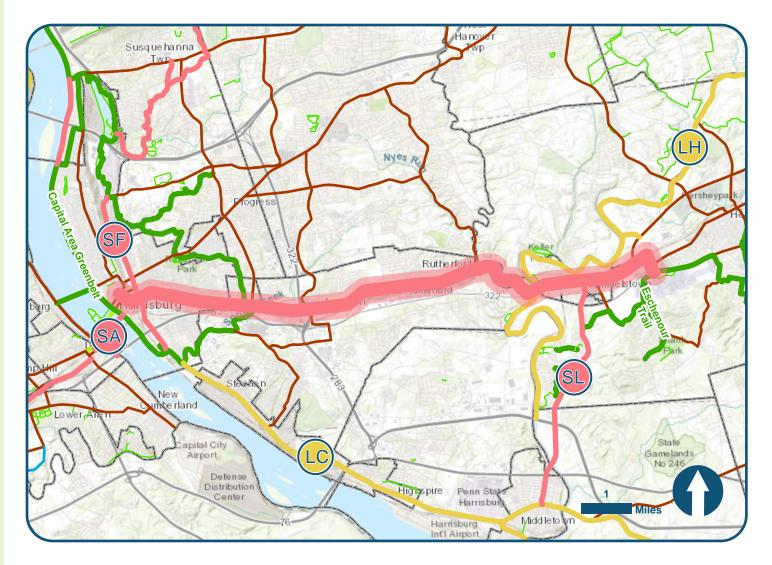
Connecting Hershey and Harrisburg through Hummelstown Borough with primarily on-road facilities along major regional corridor

### Comments

Parts of the identified corridor will be improved as part of the ongoing I-83/Eisenhower Interchange project; identified in Regional Bike Connections Study

# Legend

- Short Term Priorities
- Long Term Priorities
- Existing Minor Trails
- Existing Major Facilities
- In Development
- Proposed Off-road
- Proposed On-road



Municipality: City of Harrisburg, Paxtang & Hummelstown Boroughs, Swatara & Derry Townships
 Location: Derry Street corridor from Harrisburg to Hershey, through Hummelstown
 Length: 11.53 miles
 Non-motorized Crash History (2012-2022): 114 Crashes (2 Fatalities/22 Serious Injury)
 Relevant Studies: Regional Bicycle Connections Study









Providing off-road trails and facilities around perimeter of Bloomsburg Borough; part of connection from Borough to Little Buffalo State Park

### Comments

Important local connections to recreational opportunities; identified in Bloomfield Borough Comprehensive Plan

## Legend

- Short Term Priorities
- Long Term Priorities
- Existing Minor Trails
- Existing Major Facilities
- In Development
- Proposed Off-road
- Proposed On-road



Municipality: Bloomfield Borough Location: Bloomfield Borough municipal park and surrounding area Length: 1.94 miles Non-motorized Crash History (2012-2022): n/a Relevant Studies: Bloomfield Borough Comprehensive Plan









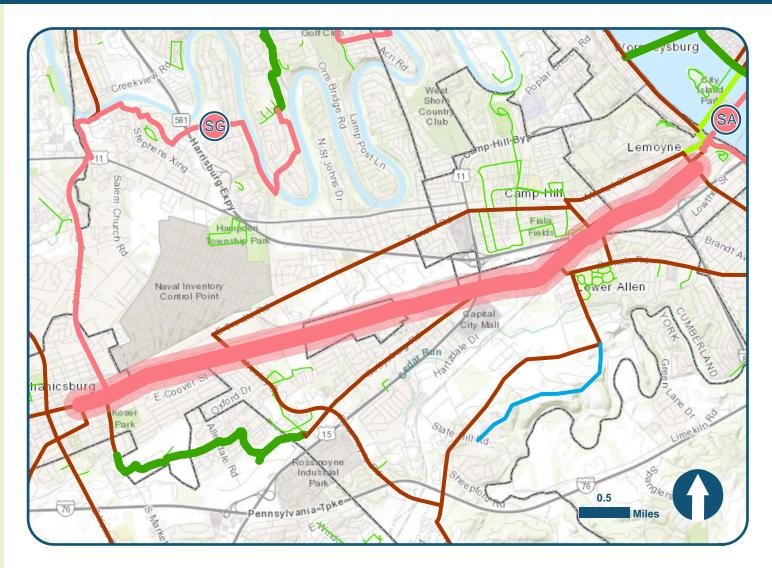
Connecting Mechanicsburg Borough to Lemoyne Borough through Shiremanstown and Lower Allen Township, primarily with on-road facilities

### Comments

Identified in Lower Allen Township Bicycle and Pedestrian Plan and Gettysburg Road Corridor Master Plan; part of PA Bike Route J and possible route of September 11 National Memorial Trail

## Legend

- Short Term Priorities
- Long Term Priorities
- Existing Minor Trails
- Existing Major Facilities
- In Development
- Proposed Off-road
- Proposed On-road



**Municipality:** Mechanicsburg, Shiremanstown, and Lemoyne Boroughs, Lower Allen Township **Location:** Mechanicsburg to Lemoyne, along Simpson Ferry Rd/Gettysburg Rd/Hummel Ave **Length:** 6.62 miles

**Non-motorized Crash History (2012-2022):** 27 total crashes (3 suspected serious injuries) **Relevant Studies:** Gettysburg Road Corridor Study & Lower Allen Township Bike/Ped Plan









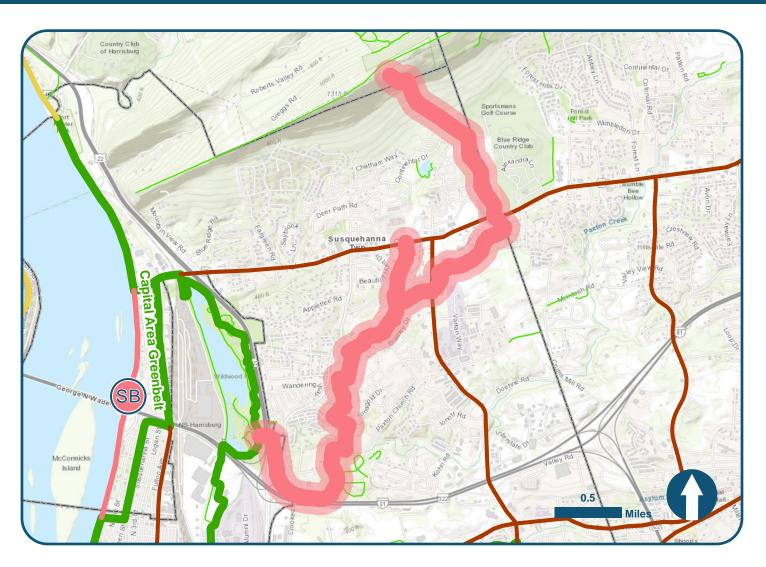
Providing an off-road facility connecting Linglestown Road (SR 39) with Capital Area Greenbelt and Wildwood Park

### Comments

Would connect numerous residential areas with commercial and recreational opportunities; identified in Susquehanna Township Active Transportation Plan

## Legend

- Short Term Priorities
- Long Term Priorities
- Existing Minor Trails
- Existing Major Facilities
- In Development
- Proposed Off-road
- Proposed On-road



Municipality: Susquehanna Township
 Location: Paxton Creek and Black Run corridors from Wildwood Lake to Linglestown Road
 Length: 5.92 miles
 Non-motorized Crash History (2012-2022): n/a
 Relevant Studies: Susquehanna Township Active Transportation Plan









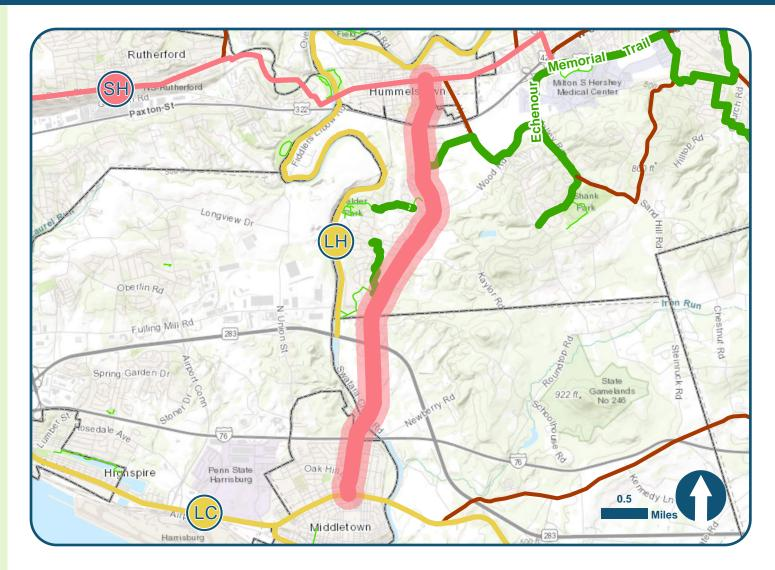
Connecting Middletown and Hummelstown Boroughs through a combination of onand off-road facilities

### Comments

Improvements on portions of corridor currently programmed on TIP (MPMS 116786); would connect to Jonathan Eschenour Memorial Trail; identified in Greater Hershey Regional Transportation Study

### Legend

- Short Term Priorities
- Long Term Priorities
- Existing Minor Trails
- Existing Major Facilities
- In Development
- Proposed Off-road
- Proposed On-road



Municipality: Londonderry, Derry, and Lower Swatara Townships
 Location: Middletown Road connecting Hummelstown to Middletown
 Length: 4.72 miles
 Non-motorized Crash History (2012-2022): 10 total crashes (1 suspected serious injury)
 Relevant Studies: Greater Hershey Regional Transportation Plan









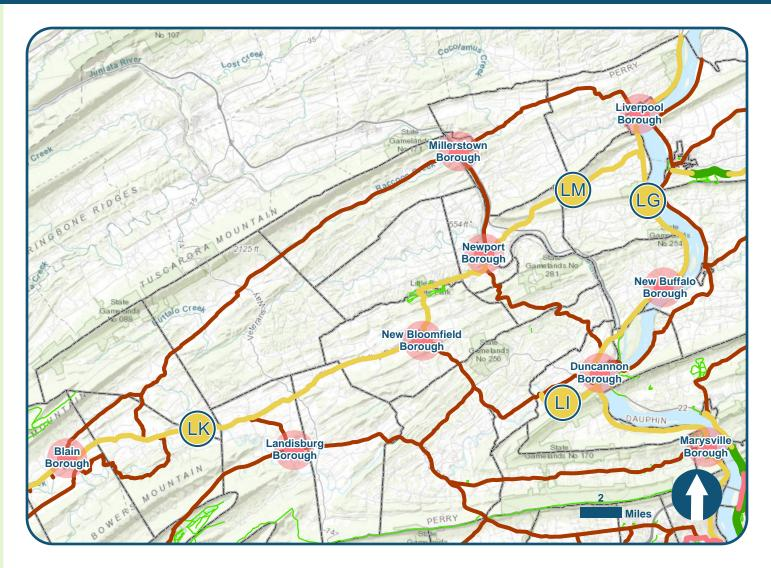
Implementation of concepts and improvements identified for all nine boroughs in Perry County Economic Vitality Plan, developed by Perry County Economic Development Authority

### Comments

Downtown improvements focused on local connections and walkability; significant economic development, place-making, and eco-/agritourism potential

# Legend

- Short Term Priorities
- Long Term Priorities
- Existing Major Facilities
- In Development
- Proposed Off-road
- Proposed On-road
- Existing Minor Trails



Municipality: Nine Perry County Boroughs Location: Perry County Length: n/a Non-motorized Crash History (2012-2022): n/a Relevant Studies: Perry County Economic Vitality Plan